

IVOA Architecture

Version 2.0

IVOA Note 2021-05-21

Working group Technical Coordination Group This version https://www.ivoa.net/documents/Arch/20210521 Latest version https://www.ivoa.net/documents/Arch Previous versions IVOAArchitecture-1.0-20101123 Author(s) Patrick Dowler, Janet Evans, Christophe Arviset, Severin Gaudet, IVOA Technical Coordination Group Editor(s)

Patrick Dowler, Janet Evans

Abstract

This note describes the technical architecture of the International Virtual Observatory Alliance (IVOA). The description is decomposed into three levels. Level 0 is a general, high level summary of the IVOA Architecture. Level 1 provides more details about components and functionalities, still without being overly technical. Finally, Level 2 displays how the IVOA standards fit into the IVOA Architecture. This architecture enables the community of resource providers to implement the FAIR principles: Findable, Accessible, Interoperable, and Reusable.

Status of this document

This is an IVOA Note expressing suggestions from and opinions of the authors. It is intended to share best practices, possible approaches, or other perspectives on interoperability with the Virtual Observatory. It should not be referenced or otherwise interpreted as a standard specification.

A list of current IVOA Recommendations and other technical documents can be found at https://www.ivoa.net/documents/.

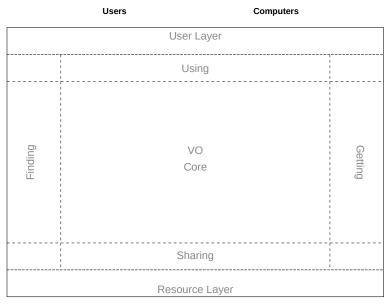
Contents

1	IVOA Architecture Level 0	4
2	IVOA Architecture Level 1	5
3	IVOA Architecture Level 2	7
4	Authentication and Authorization	8
	4.1 SSO	. 8
	4.2 CDP	. 8
	4.3 GMS - Draft	9
5	Application and Format Standards	9
	5.1 HiPS	. 9
	5.2 MOC	. 10
	5.3 VOTable	. 10
	5.4 SAMP	. 10
6	Semantics Standards	10
	6.1 Vocabularies	. 11
	6.2 VOUnits	. 11
	6.3 UCD	. 12
7	Registry Standards	12
	7.1 Identifier	13
	7.2 VOResource	. 13
	7.3 VODataService	13
	7.4 Registry Interface	13
	7.5 Resource Metadata	. 14
	7.6 RegTAP	. 14
	7.7 SimpleDALRegExt	. 14
	7.8 StandardsRegExt	. 14
	7.9 TAPRegExt	15

8	Dat	a Model Standards	15
	8.1	VO-DML	16
	8.2	CharDM	16
	8.3	ObsCoreDM	17
	8.4	PhotDM	17
	8.5	ProvenanceDM	17
	8.6	SimDM	18
	8.7	SSLDM	18
	8.8	SpectralDM	18
	8.9	VOEvent	19
	8.10	STC	19
	8.11	Coords	19
	8.12	Meas	20
	8.13	Transform - Draft	20
	8.14	DatasetDM - Draft	20
	8.15	CubeDM - Draft	20
	8.16	ObsLocTAP	20
	8.17	EPN-TAP	21
0	Det	- Access Standards	01
9	Dat	a Access Standards	21
	0 1		00
	9.1	ADQL	22
	9.2	ConeSearch	22
	9.2 9.3	ConeSearch	22 22
	9.2 9.3 9.4	ConeSearch DALI DataLink	22 22 23
	9.2 9.3 9.4 9.5	ConeSearchDALIDataLinkObjVisSAP - Draft	22 22 23 23
	 9.2 9.3 9.4 9.5 9.6 	ConeSearch	22 22 23 23 23
	 9.2 9.3 9.4 9.5 9.6 9.7 	ConeSearch	22 22 23 23 23 23 24
	 9.2 9.3 9.4 9.5 9.6 9.7 9.8 	ConeSearch	22 22 23 23 23 24 24
	 9.2 9.3 9.4 9.5 9.6 9.7 9.8 9.9 	ConeSearch	 22 22 23 23 24 24 25
	 9.2 9.3 9.4 9.5 9.6 9.7 9.8 9.9 9.10 	ConeSearch	22 22 23 23 23 24 24 25 25
	9.2 9.3 9.4 9.5 9.6 9.7 9.8 9.9 9.10 9.11	ConeSearch	22 22 23 23 23 24 24 25 25 26
	9.2 9.3 9.4 9.5 9.6 9.7 9.8 9.9 9.10 9.11	ConeSearch	22 22 23 23 23 24 24 25 25
10	$\begin{array}{c} 9.2 \\ 9.3 \\ 9.4 \\ 9.5 \\ 9.6 \\ 9.7 \\ 9.8 \\ 9.9 \\ 9.10 \\ 9.11 \\ 9.12 \end{array}$	ConeSearch	22 22 23 23 23 24 24 25 25 26
10	9.2 9.3 9.4 9.5 9.6 9.7 9.8 9.9 9.10 9.11 9.12 Infr	ConeSearch	22 22 23 23 23 24 24 25 25 26 26
10	9.2 9.3 9.4 9.5 9.6 9.7 9.8 9.9 9.10 9.11 9.12 Infr 10.1	ConeSearch	22 22 23 23 23 24 24 25 25 26 26 26 26
10	9.2 9.3 9.4 9.5 9.6 9.7 9.8 9.9 9.10 9.11 9.12 0 Infr 10.1 10.2	ConeSearch DALI DataLink ObjVisSAP - Draft SIA SimDAL SLAP SSAP SODA TAP VTP Sastructure Resource Standards PDL	22 22 23 23 23 24 24 25 25 26 26 26 26
10	9.2 9.3 9.4 9.5 9.6 9.7 9.8 9.9 9.10 9.11 9.12 0 Infr 10.1 10.2 10.3	ConeSearch	22 22 23 23 23 24 24 25 25 26 26 26 26 27

Acknowledgments

1 IVOA Architecture Level 0



Providers

Figure 1: IVOA Architecture Level 0

Astronomy produces large amounts of data of many kinds, coming from various sources: science space missions, ground based telescopes, theoretical models, compilation of results, etc. These data are usually managed by large data centres or smaller teams and they provide the scientific community with data and/or computing services through the Internet. This is the Resource Layer.

The "consumers" of these data and computing services, be it individual researchers, research teams or computer systems, interact with the User Layer.

The Virtual Observatory (VO) is the necessary "middle layer" framework connecting the Resource Layer to the User Layer in a seamless and transparent manner. Like the web which enables end users and machines to access documents and services wherever and however they are stored, the VO enables the astronomical scientific community to access astronomical resources wherever and however they are stored by the astronomical data and services providers. The VO provides a technical framework for the providers to enable users to discover data collections and services ("Findable') and to use them for science and public outreach ("Accessible"). To enable these functionalities in perpetuity, it defines some core astronomically-oriented standards so data from different providers can be combined ("Interoperable") to enable new scientific discoveries ("Reusable").

The IVOA Architecture uses terms "Finding", "Getting", "Using", and "Sharing"; these are collectively equivalent to "Findable", "Accessible", "Interoperable", and "Reusable": the FAIR principles have always been the basis of the IVOA Architecture even before the term was formally coined (Wilkinson and Dumontier et al., 2016). The world wide astronomy community has long supported sharing and reusability of data (e.g. through standards like FITS (Hanisch and Farris et al., 2001)). Within the IVOA community, interoperability has been the cornerstone of development of standards and the concepts of reusability and interoperability go beyond metadata and data as they also guide the development of standards for applications, services, and infrastructure for research, education, and public outreach.

2 IVOA Architecture Level 1

Level 1 of the IVOA architecture is an extension to the Level 0, displaying more details about the functionalities and building blocks within the different layers. For completeness, part of the description is repeated from the Level 0, so the Level 1 description can be used as a self-contained block.

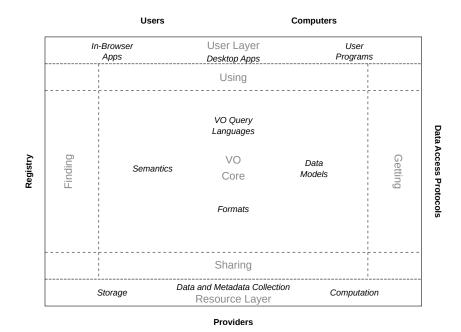


Figure 2: IVOA Architecture Level 1

Astronomy produces large amounts of data of many kinds, coming from

various sources: science space missions, ground based telescopes, theoretical models, compilation of results, etc. These data are usually managed by large data centres or smaller teams. These providers provide the scientific community with data and computing services through the Internet. These resources provided can be:

- 1. data collections (images, spectra, time series, theoretical models, catalogues, etc.) with their associated descriptive metadata and access services.
- 2. storage services for users and for processing
- 3. computing services to process data from data collections and from users

This is the Resource Layer.

The "consumers" of these data and computing services, be it individual researchers, research teams or computer systems, interact with the User Layer of the IVOA architecture. These interactions can be through browser based applications in a typical web browser, standalone desktop applications or scriptable applications that can be used in interactive and batch mode by a computer.

The Virtual Observatory is the necessary "middle layer" framework that connects the Resource Layer to the User Layer in a seamless and transparent manner. Like the web that enables end users and machines to access transparently documents and services wherever and however they are stored, the VO enables the astronomical scientific community to access astronomical resources wherever and however they are stored by the astronomical data and services providers. The VO provides a technical framework for the providers and the consumers to share their data and services ("Sharing"). Registries function as the "yellow pages" of the VO, collecting metadata about data resources and information services into a queryable database. Like the VO resources and services themselves, the registry is also distributed. Replicas exist around the network, both for redundancy and for more specialized collections. Access to data and metadata collections is available through Data Access Protocols, which specify a uniform way of getting data and metadata from various different providers. To allow these functionalities, the definition of some core astronomically-oriented standards ("VO Core") is necessary. In particular, defining common formats and data models and using common semantics is required to have a uniform and common description of astronomical datasets so they can become interoperable and queryable through standard query languages to enable cross analysis amongst various datasets. Additional standards are required within the User Layer to enable user authentication to proprietary datasets and storage elements as well as interoperability amongst VO applications ("Using").

3 IVOA Architecture Level 2

Level 2 of the IVOA Architecture is similar to the Level 1, but adds all the IVOA standards in their corresponding layer. Some standards have already been approved and recommended (blue boxes with an outer line) while others are still a work in progress (blue boxes without an outer line).

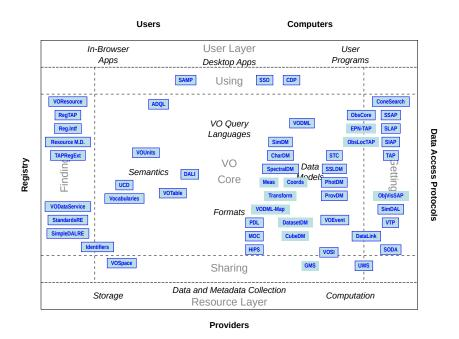


Figure 3: IVOA Architecture Level 2

Note that this list (and standard status) will naturally evolve with time. Driven by science use cases and implementation experience, existing standards will be updated and new standards will be identified and added to that Fig. 3.

The following sections of this document provide a summary description of each current standard, including a description of where it fits in the overall IVOA architecture along with links with other IVOA standards. The links (arrows) in the diagrams below indicate a "used by" dependency: readers wanting to understand the full scope of a standard will also need to review the other standards represented in each box of the diagrams. The standards shown in blue boxes are the subject of the section; boxes in light gray can be found in a different section/diagram. In some cases, green boxes are used to show external standards that provide an important or notable part of the IVOA standard. A white rounded box around several standards indicates a group of standards that share dependencies (to simplify the diagrams).

4 Authentication and Authorization

Authentication is a process by which you verify that someone is who they claim they are. Authorization is the process of establishing if the user (who is already authenticated), is permitted to have access to a resource. The authentication and authorization architecture is primarily an endorsement of existing industry standards and technologies that suit the use cases of the IVOA community. The standards in this area provide some recommendations and "glue" so that participants (application developers, metadata and data providers, and resource providers) can easily implement interoperable systems.

Authentication and authorization are generally orthogonal to other standards and there are minimal direct dependencies on them. Implementors of other standards (e.g. Sec. 9 and 10) "combine" these A & A recommendations where necessary to support local policies and requirements.

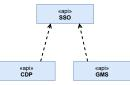


Figure 4: Authentication and Authorization Standards and Dependencies

4.1 SSO

The Single-Sign-On (SSO) (Taffoni and Schaaf et al., 2017) profile describes authentication mechanisms. Approved client-server authentication mechanisms are described for the IVOA single-sign-on profile: No Authentication; HTTP Basic Authentication; TLS with passwords; TLS with client certificates; Cookies; Open Authentication; Security Assertion Markup Language; OpenID. Normative rules are given for the implementation of these mechanisms, mainly by reference to pre-existing standards.

4.2 CDP

The Credential Delegation Protocol (CDP) (Plante and Graham et al., 2010) allows a client program to delegate a user's credentials to a service such that that service may make requests of other services in the name of that user. The protocol defines a REST service that works alongside other IVO services to enable such a delegation in a secure manner. In addition to defining the specifics of the service protocol, the standard document describes how a delegation service is registered in an IVOA registry along with the services it supports. The specification also explains how one can determine from a service registration that it requires the use of a supporting delegation service.

4.3 GMS - Draft

The Group Membership Service (GMS, WD) specification describes a service interface for determining whether a user is a member of a group. Membership information can be used to protect access to proprietary resources. When an authorization decision is needed (whether to grant or deny access to a proprietary resource), a call to GMS can be made to see if the requesting user is a member of the group assigned to protect the resource in question. Examples of proprietary resources are wide ranging but include: observation data and metadata and scarce or limited services and infrastructure. Because this specification details how a single group can protect multiple, potentially distributed, resources, it allows for the representation of teams with common authorization rights. The members of such teams can span multiple organizations but can be managed within a single service. In this way, GMS offers an interoperable, flexible, and scalable mechanism for sharing proprietary assets with a potentially dynamic set of team members.

5 Application and Format Standards

Application and Format Standards are focused on standards that support data formats and protocols that enable astronomy software tools to interoperate and communicate. IVOA members have recognised that building a monolithic tool that attempts to fulfil all the requirements of all users is impractical, and it is a better use of our limited resources to enable individual tools to work together better. One element of this is defining common file formats for the exchange of data between different applications. Another important component is a messaging system that enables the applications to share data and take advantage of each other's functionality.

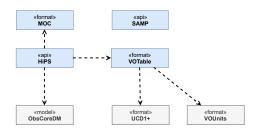


Figure 5: Application and Format Standards and Dependencies

5.1 HiPS

Hierarchical Progressive Survey (HiPS) (Fernique and Allen et al., 2017) is a hierarchical scheme for the description, storage and access of sky survey data. The system is based on hierarchical tiling of sky regions at finer and finer spatial resolution which facilitates a progressive view of a survey, and supports multi-resolution zooming and panning. HiPS uses the HEALPix tessellation of the sky as the basis for the scheme and is implemented as a simple file structure with a direct indexing scheme that leads to practical implementations.

5.2 MOC

The Multi-Order Coverage Map (MOC) (Fernique and Boch et al., 2019) is a method to specify coverage as an arbitrary sky regions. The goal is to be able to provide a very fast comparison mechanism between coverage maps. The mechanism is based on the HEALPix sky tessellation algorithm. It is essentially a simple way to map regions of the sky into hierarchically grouped predefined cells.

5.3 VOTable

The VOTable (Ochsenbein and Taylor et al., 2019) format is an XML standard for the interchange of data represented as a set of tables. In this context, a table is an unordered set of rows, each of a uniform structure, as specified in the table description (the table metadata). Each row in a table is a sequence of table cells, and each of these contains either a primitive data type, or an array of such primitives. VOTable is derived from the Astrores format (Accomazzi and Albrecht et al., 2001), itself modeled on the FITS Table format (Hanisch and Farris et al., 2001); VOTable was designed to be close to the FITS Binary Table format.

5.4 **SAMP**

The Simple Application Messaging Protocol (SAMP) (Boch and Fitzpatrick et al., 2009) is a messaging protocol that enables astronomy software tools to interoperate and communicate. SAMP supports communication between applications on the desktop and in web browsers, and is also intended to form a framework for more general messaging requirements.

6 Semantics Standards

An interoperable data infrastructure needs common languages in many places: From common designations of units to labels for physical quantities, from common names of reference frames and time scales to mutually understandable subject categories, from relationship types between VO resources ("this service publishes images from A and spectra fom B") to fixed names for the messengers that produced the signals recorded. The VO's semantics standards provide the basis of forming such consensual "vocabularies", which are, at their root, sets of labeled concepts (which in turn are sets of entities clients deal with). We also take care that, whereever possible, our vocabularies are interoperable with the rest of the semantic web by adopting the W3C's Resource Description Framework RDF.

The vocabularies themselves are usually introduced by standards that use them and are then maintained on the VO's repository of vocabularies¹. In some cases, however, we go beyond RDF, usually because the labels have an intrinsic syntax. In these cases, the Semantics WG issues separate standards defining how to build and interpret these labels. Currently, this is the case for unit strings and for the Unified Content Descriptors discussed below.

«format» VOUnits
«format» Vocabularies

Figure 6: Semantics Standards and Dependencies

6.1 Vocabularies

Vocabularies in the VO is a Recommendation for how to build and use consensus vocabularies in the Virtual Observatory. It supports both "soft" vocabularies based on the Simple Knowledge Organisation System SKOS and "hard" vocabularies based on RDF schema, where the latter organise their concepts in strict trees. The "hard" vocabularies enable simple inference with relatively little effort on the side of the clients. An example could be "give me all links giving auxiliary data for the current dataset" in datalink, where vocabulary-aware clients will also return links tagged as weight maps, errors, or noise estimates.

This standard also details the maintenance of the VO's vocabulary repository, in particular as regards adding vocabularies or concepts within them.

6.2 VOUnits

VOUnits (Derriere and Gray et al., 2014) describes how to serialise unit strings within the Virtual Observatory, in particular (but by no means limited to) in the *unit* attribute in VOTable. It hence defines the atomic units, prefixes applicable, and the syntax of expressions using such prefixed atomic units.

An important design goal was consistency with other standards (BIPM, ISO/IEC and the IAU) that are relevant in the astronomical community.

¹http://www.ivoa.net/rdf

The intention is that units written to conform to VOUnits will likely also be parsable by other well-known parsers.

6.3 UCD

Unified Content Descriptors (UCD) citep2019ivoa.spec.1007G are a way to denote astronomical data quantities. The UCD formalism first defines a list of "atoms", in effect a controlled vocabulary with a hierarchy implied through dots (e.g., **pos** denotes positions, **pos**.eq equatorial positions); this list is currently maintained as an Endorsed Note.

The atoms can then be combined into more complex labels containing qualifications. For instance, phot.mag;em.opt.V denotes a magnitude in the V band, phot.flux;em.opt.V a flux in the same band. The UCD standard defines how these compound UCDs are built, and the UCD list defines restrictions as to where in complete UCDs atoms can be used: some atoms can only be "primary", others are only available as qualifiers. For instance, stat.error can only appear at the start of a UCD, which ensures that "Error in redshift" will be encoded as stat.error;src.redshift rather than the other way round.

The UCD ecosystem is completed by another standard on how new atoms are adopted to the list of UCDs.

7 Registry Standards

The IVOA Registry provides a mechanism with which VO applications can discover and select resources that are relevant for a particular scientific problem. The VO specification defines the operation of this system. It is based on a general, distributed model composed of searchable and publishing registries. There are three components: (a) an interface for harvesting publishing registries, which builds upon the Open Archives Initiative Protocol for Metadata Harvesting. (b) A VOResource extension for registering registry services and description of a central list of said IVOA registry services. (c) A Registry of Registries as the root component of data discovery in the VO.

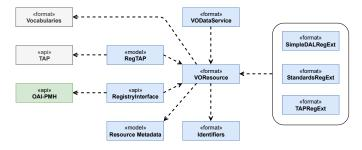


Figure 7: Registry Standards and Dependencies

There are a number of standards associated with the registry to enable registration and discovery of services in the Registry. Figure 7 shows how various Registry standards relate to each other.

7.1 Identifier

An IVOA Resource Identifier (or IVOA identifier or IVOA ID for short) (Demleitner and Plante et al., 2016) is a globally unique reference to a resource represented in a compact, ASCII-text format. An IVOA identifier MUST always refer to a resource that has been registered with an IVOA-compliant registry; that is, it should be possible to use the ID to get a description of the resource from a compliant registry somewhere in the VO environment.

7.2 VOResource

VOResource (Plante and Demleitner et al., 2018) describes an encoding standard for IVOA Resource Metadata. The primary intended use of VOResource is to provide an XML interchange format for use with resource registries. A registry is a repository of resource descriptions and is employed by users and applications to discover resources. VOResource can be used to pass descriptions from publishers to registries and then from registries to applications. Another intended use is as a language for services to describe themselves directly.

7.3 VODataService

The VODataService (Plante and Stébé et al., 2010) standard makes discovery possible. It is an encoding standard that enables one to describe how the data underlying the resource covers the sky as well as their frequency and time. VODataService also enables detailed descriptions of tables that include information useful to the discovery of tabular data.

7.4 Registry Interface

The Registry Interface (Dower and Demleitner et al., 2018) defines the interfaces that support interactions between applications and registries as well as between the registries themselves. It is based on a general, distributed model composed of searchable and publishing registries. The specification has two main components: (a) an interface for searching and (b) an interface for harvesting. Finally, Registry Interface details the metadata used to describe registries themselves as resources using an extension of the VOResource metadata schema.

7.5 Resource Metadata

The Resource Metadata (Hanisch and IVOA Resource Registry Working Group et al., 2007) standard represents the essential capability to describe what data and computational facilities are available where, and once identified, how to use them. The data themselves have associated metadata (e.g., FITS keywords), and similarly we require metadata about data collections and data services so that VO users can easily find information of interest.

7.6 RegTAP

The Registry Relational Schema for Table Access Protocol (RegTAP) (Demleitner and Harrison et al., 2019) provides a mechanism with which VO applications can discover and select resources - first and foremost data and services - that are relevant for a particular scientific problem. This specification defines an interface for searching this resource metadata based on the IVOA's TAP protocol. It specifies a set of tables that comprise a useful subset of the information contained in the registry records, as well as the table's data content in terms of the XML VOResource data model. The general design of the system is geared towards allowing easy authoring of queries.

7.7 SimpleDALRegExt

Describing Simple Data Access Services (SimpleDALRegExt) (Plante and Demleitner et al., 2017) is part of the registry standards that make discovery of Simple DAL services possible (e.g., SIAP, SCS, SSAP, SLAP). SimpleDALRegExt refers to an encoding standard for a specialized extension of the IVOA Resource Metadata that is useful for describing VO Simple DAL Services. By registering a VO Application in a Registry, it gets a unique IVOA Resource Identifier which then can be referred to by other applications and services.

7.8 StandardsRegExt

The Standards registry extension (StandardsRegExt) (Harrison and Burke et al., 2012) is part of the registry standards that make discovery of VO Standards possible. StandardsRegExt refers to an encoding standard for a specialized extension of the IVOA Resource Metadata that is useful for describing a VO Standard. By registering an IVOA Standard in a Registry, it gets a unique IVOA Resource Identifier which then can be referred to in other resource descriptions, namely for services that support the standard.

7.9 TAPRegExt

The Table Access Protocol registry extension (TAPRegExt) (Demleitner and Dowler et al., 2012) is part of the registry standards that make discovery of VO TAP Services possible. TAPRegExt refers to an encoding standard for a specialized extension of the IVOA Resource Metadata that is useful for describing VO Applications. By registering a VO TAP Service in a Registry, it gets a unique IVOA Resource Identifier which then can be referred to by other applications and services. In the context of registering TAP services, an important role filled by TAPRegExt is the communication of supported data models to the registry.

8 Data Model Standards

The key element for achieving interoperability among actors sharing data is the definition of shared standard data models. Shared data models enable rich and robust information sharing between heterogeneous providers and users through a standard structure, semantics, and formats; data models are the foundation for this exchange.

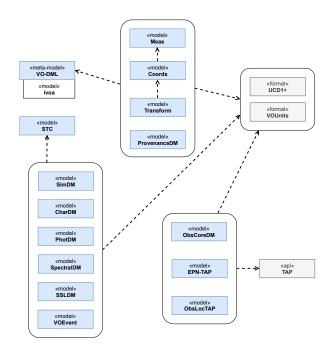


Figure 8: Data Model Standards and Dependencies

8.1 VO-DML

The VO Data Modelling Language (VO-DML) (Lemson and Laurino et al., 2018) defines a standard modelling language, or meta-model, for expressing data models in the IVOA. Adopting such a uniform language for all models allows these to be used in a homogeneous manner and allows a consistent definition of reuse of one model by another. The particular language defined here includes a consistent identification mechanism for model which allows these to be referenced in an explicit and uniform manner also from other contexts, in particular from othe IVOA standard formats such as VOTable. The language defined in this specification is named VO-DML (VO Data Modeling Language). VO-DML is a conceptual modeling language that is agnostic of serializations, or physical representations. This allows it to be designed to fit as many purposes as possible. VO-DML is directly based on UML, and can be seen as a particular representation of a UML2 Profile. VO-DML is restricted to describing static data structures and from UML it only uses a subset of the elements defined in its language for describing "Class Diagrams". Its concepts can be easily mapped to equivalent data modelling concepts in other representations such as relational databases, XML schemas and object-oriented computer languages. VO-DML has a representation as a simple XML dialect named VO-DML/XML that must be used to provide the formal representation of a VO-DML data model. VO-DML/XML aims to be concise, explicit and easy to parse and use in code that needs to interpret annotated data sets. VO-DML as described in this document is an example of a domain specific modeling language, where the domain here is defined as the set of data and meta-data structures handled in the IVOA and Astronomy at large. VO-DML provides a custom representation of such a language and as a side effect allows the creation and use of standards compliant data models outside of the IVOA standards context.

8.2 CharDM

The Characterisation Data Model (CharDM) (Louys and Richards et al., 2008) defines the high level metadata necessary to describe the physical parameter space of observed or simulated astronomical data sets, such as 2D-images, data cubes, X-ray event lists, and IFU data. This model is an abstraction which can be used to derive a structured description of any relevant data and thus to facilitate its discovery and scientific interpretation. The model aims at facilitating the manipulation of heterogeneous data in any VO framework or portal. A VO Characterisation instance can include descriptions of the data axes, the range of coordinates covered by the data, and details of the data sampling and resolution on each axis. These descriptions should be in terms of physical variables, independent of instrumental signatures as far as possible.

8.3 ObsCoreDM

The Observation Data Model Core Components (ObsCoreDM) (Louys and Tody et al., 2017) specifies the metadata that are necessary to perform data discovery when querying data centers for astronomical observations of interest. It exposes use-cases to be carried out, explains the model and provides guidelines for its implementation as a data access service based on the Table Access Protocol (TAP). It aims at providing a simple model easy to understand and to implement by data providers that wish to publish their data into the Virtual Observatory. This interface integrates data modeling and data access aspects in a single service and is named ObsTAP. It will be referenced as such in the IVOA registries. In this document, the Observation Data Model Core Components (ObsCoreDM) defines the core components of queryable metadata required for global discovery of observational data. It is meant to allow a single query to be posed to TAP services at multiple sites to perform global data discovery without having to understand the details of the services present at each site. It defines a minimal set of basic metadata and thus allows for a reasonable cost of implementation by data providers. The combination of the ObsCoreDM with TAP is referred to as an ObsTAP service. As with most of the VO Data Models, ObsCoreDM makes use of STC, Utypes, Units and UCDs. The ObsCoreDM can be serialized as a VOTable. ObsCoreDM can make reference to more complete data models such as Characterisation DM, Spectrum DM or Simple Spectral Line Data Model (SSLDM). The current specification on the contrary provides guidelines for implementing these concepts using the TAP protocol and answering ADQL queries. It is dedicated to global discovery.

8.4 PhotDM

The Photometry Data Model (PhotDM) (Salgado and Osuna et al., 2013) describes photometry filters, photometric systems, magnitude systems, zero points and its interrelation with the other IVOA data models through a simple data model. Particular attention is given necessarily to optical photometry where specifications of magnitude systems and photometric zero points are required to convert photometric measurements into physical flux density units.

8.5 ProvenanceDM

The Provenance Data Model (Servillat and Riebe et al., 2020) describes how provenance information can be modeled, stored and exchanged within the astronomical community in a standardized way. We follow the definition of provenance as proposed by the W3C, i.e. that "provenance is information about entities, activities, and people involved in producing a piece of data or thing, which can be used to form assessments about its quality, reliability or trustworthiness". Such provenance information in astronomy is important to enable any scientist to trace back the origin of a dataset (e.g. an image, spectrum, catalog or single points in a spectral energy distribution diagram or a light curve), a document (e.g. an article, a technical note) or a device (e.g. a camera, a telescope), learn about the people and organizations involved in a project and assess the reliability, quality as well as the usefulness of the dataset, document or device for her own scientific work.

8.6 SimDM

The Simulation Data Model (SimDM) (Lemson and Wozniak et al., 2012) describes numerical computer simulations of astrophysical systems. The primary goal of this standard is to support discovery of simulations by describing those aspects of them that scientists might wish to query on, i.e. it is a model for meta-data describing simulations. This document does not propose a protocol for using this model. IVOA protocols are being developed and are supposed to use the model, either in its original form or in a form derived from the model proposed here, but more suited to the particular protocol.

8.7 SSLDM

The Simple Spectral Lines Data Model (SSLDM) (Osuna, Salgado, Guainazzi, Dubernet and Roueff, 2010) describes spectral line transitions. The main objective of the model is to integrate with and support the Simple Line Access Protocol, with which it forms a compact unit. This integration allows seamless access to Spectral Line Transitions available worldwide in the VO context. This model does not provide a complete description of Atomic and Molecular Physics, which scope is outside of this document. In the astrophysical sense, a line is considered as the result of a transition between two energy levels. Under the basis of this assumption, a whole set of objects and attributes have been derived to define properly the necessary information to describe lines appearing in astrophysical contexts.

8.8 SpectralDM

The Spectral Data Model (McDowell and Tody et al., 2007) describes the structure of spectrophotometric datasets with spectral and temporal coordinates and associated metadata. This data model may be used to represent spectra, time series data, segments of SED (Spectral Energy Distributions) and other spectral or temporal associations.

8.9 VOEvent

The VOEvent model (Seaman and Williams et al., 2006) defines the content and meaning of a standard information packet for representing, transmitting, publishing and archiving information about a transient celestial event, with the implication that timely follow-up is of interest. The objective is to motivate the observation of targets-of-opportunity, to drive robotic telescopes, to trigger archive searches, and to alert the community. VOEvent is focused on the reporting of photon events, but events mediated by disparate phenomena such as neutrinos, gravitational waves, and solar or atmospheric particle bursts may also be reported.

Structured data is used, rather than natural language, so that automated systems can effectively interpret VOEvent packets. Each packet may contain zero or more of the "who, what, where, when, how" of a detected event, but in addition, may contain a hypothesis (a "why") regarding the nature of the underlying physical cause of the event. Citations to previous VOEvents may be used to place each event in its correct context. Proper curation is encouraged throughout each event's life cycle from discovery through successive follow-ups. VOEvent packets gain persistent identifiers and are typically stored in databases reached via registries. VOEvent packets may therefore reference other packets in various ways. Packets are encouraged to be small and to be processed quickly. This standard does not define a transport layer or the design of clients, repositories, publishers or brokers; it does not cover policy issues such as who can publish, who can build a registry of events, who can subscribe to a particular registry, nor the intellectual property issues.

8.10 STC

The Space-Time Coordinate (STC) (Rots, 2007) metadata for the Virtual Observatory describes the coordinate axes of astronomical data. It details the various components, highlights some implementation considerations, presents a complete set of UML diagrams, and discusses the relation between STC and certain other parts of the Data Model. Two serializations are discussed: XML (STC-X) and ascii string (STC-S); the former is an integral part of the model.

8.11 Coords

The Coordinates Data Model (PR) covers the following concepts: description of single and multi-dimensional coordinate space and coordinates within that space, cordinate frames providing metadata describing the origin and orientation of the coordinate space, the definition of simple domain-specific coordinate types for the most common use cases, and description of the coordinate systems domain space. This model is a refactored subset of the original STC data model.

8.12 Meas

The Measurements Data Model (PR) covers the description of measured or determined astronomical data to enable the association of the determined "value" with corresponding errors. In this model, the "value" is given by the various coordinate types of the coordinates data model plus a description of the error model. This model is a refactored subset of the original STC data model.

8.13 Transform - Draft

The Transform Data Model (WD) covers the World Coordinate System transform component and includes the following concepts: the description of mathematical operations which form the building blocks for conversions from one coordinate space to another, and the combination of individual operations into an arbitrarily complex transform.

8.14 DatasetDM - Draft

The Dataset Data Model (WD) provides a data model describing the structure and content of generic Dataset metadata for the IVOA. This is a highlevel model which is to be referenced and extended by other models describing specific types of Datasets and Data products. In this document, we specify the generic Dataset, as well as an ObservationDataset model which covers the class of Datasets which are derived from an Observation. At the time of this writing, there is no formal Observation-Experiment model for the IVOA, so we include a hypothetical Observation-Experiment model to serve as a placeholder.

8.15 CubeDM - Draft

This Cube Data Model (WD) presents an abstracted representation of N-Dimensional cube datasets and serves as a framework on which to construct models for more specialized Astronomical datasets.

8.16 ObsLocTAP

The Observation Locator Table Access Protocol (ObsLocTAP, PR) defines a data model for scheduled observations and a method to run queries over compliant data, using several Virtual Observatory technologies. The data model builds on the ObsCore data model, removing elements associated with dataset access that are not available during the planning phase. In this way, this standard is focused on access to metadata related to the planning of a certain observatory, more than on access to the scientific data products. Also, the data model will be focused on discovery of planned observations, which is very useful information for multi-wavelength coordination observations, re-planning information propagation, follow-up of Targets of Opportunity alerts, preparation of proposals, etc. As with ObsCore, a serialisation into a relational table is defined, which allows users to run complex queries using the IVOA Table Access Protocol. The document also prescribes how to register and discover ObsLocTAP services.

8.17 EPN-TAP

The Euro Planetary Networt TAP (EPN-TAP, PR) framework describes use of TAP with the EPNcore metadata dictionary. The EPNcore metadata dictionary defines the core components that are necessary to perform data discovery in the Solar System related science fields. It includes keywords to describe data products coverage (temporal, spectral, spatial, photometric), origin (instrument, facility), content (target, physical parameters), access, references, etc. Its implementation with TAP (Table Access Protocol) is presented, including service registration guidelines. Topical extension metadata dictionaries are also presented.

9 Data Access Standards

The data access standards define API for querying and accessing data holdings. These standards are primarily implemented by data providers so that the community can use agreed and shared tools to interact with the data holdings.

As it is visible from Fig. 9 interconnection of data access standards is, currently, quite complicated, even without taking into account general VO landscape dependencies. This depends on two main factors: standards not yet updated to rely on DALI (Sec. 9.3) and *simple access* (parametric query solutions) with respect to *relational tableset based* (supported through TAP, Sec. 9.11) protocols.

Besides that, some specific cases and standards complete or support the data access solutions:

- ADQL: a SQL-based language to bring astrophysics specific solutions in querying relational databases;
- VTP: a specific transport protocol to broadcast VOEvent messages;
- SimDAL: a dedicated access protocol, using SimDM structure and concepts to allow access to simulated data collections.

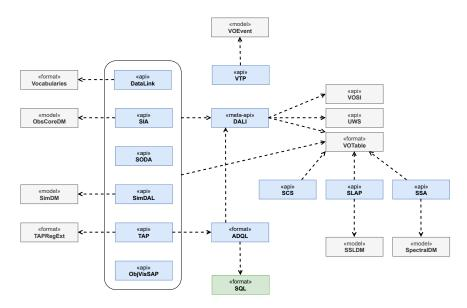


Figure 9: Data Access Standards and Dependencies

Here follow brief descriptions of the access layer's standards, roughly order as: baseline standards, datasets/records discovery, data access solutions, peculiar standards.

9.1 ADQL

The Astronomical Data Query Language (ADQL) (Osuna and Ortiz et al., 2008) has been developed based on SQL92. This document describes the subset of the SQL grammar supported by ADQL. Special restrictions and extensions to SQL92 have been defined in order to support generic and astronomy specific operations.

9.2 ConeSearch

The (simple) Cone Search (Plante and Williams et al., 2008) API specification defines a simple query protocol for retrieving records from a catalog of astronomical sources. The query describes sky position and an angular distance, defining a cone on the sky. The response returns a list of astronomical sources from the catalog whose positions lie within the cone, formatted as a VOTable.

9.3 DALI

The Data Access Layer Interface (DALI) (Dowler and Demleitner et al., 2017) defines the base web service interfaces common to all Data Access

Layer (DAL) services. This standard defines the behaviour of common resources, the meaning and use of common parameters, success and error responses, and DAL service registration. The goal of this specification is to define the common elements that are shared across DAL services in order to foster consistency across concrete DAL service specifications and to enable standard re-usable client and service implementations and libraries to be written and widely adopted.

9.4 DataLink

The DataLink (Dowler, Bonnarel, Michel and Demleitner, 2015) API specification describes the linking of data discovery metadata to access to the data itself, further detailed metadata, related resources, and to services that perform operations on the data. The web service capability supports a drilldown into the details of a specific dataset and provides a set of links to the dataset file(s) and related resources. This specification also includes a VOTable-specific method of providing descriptions of one or more services and their input(s), usually using parameter values from elsewhere in the VOTable document. Providers are able to describe services that are relevant to the records (usually datasets with identifiers) by including service descriptors in a result document.

9.5 ObjVisSAP - Draft

The Object Visibility Simple Access Protocol (ObjVisSAP, WD) is an IVOA Data Access protocol which defines the standard for retrieving object constraint-free visibility time intervals through a uniform interface within the VO framework for given object coordinates to be observed by a given Astronomical Observatory. The ObjVisSAP interface is meant to be reasonably simple to be implemented by service providers. A basic query will be done introducing a set of sky coordinates and a given time period (optional). The service returns a list of constraint-free visibility time intervals formatted as VOTable. Thus, an implementation of the service may support additional search parameters (some of which may be custom to that particular service) to more finely control the selection of the visibility periods. The specification also describes how the search on extra parameters has to be done.

9.6 SIA

The Simple Image Access (SIA) (Dowler, Bonnarel and Tody, 2015) protocol provides capabilities for the discovery, description, access, and retrieval of multi-dimensional image datasets, including 2-D images as well as datacubes of three or more dimensions. SIA data discovery is based on the ObsCore Data Model, which primarily describes data products by the physical axes (spatial, spectral, time, and polarization). Image datasets with dimension greater than 2 are often referred to as datacubes, cube or image cube datasets and may be considered examples of hypercube or n-cube data. In this document the term "image" refers to general multi-dimensional datasets and is synonymous with these other terms unless the image dimensionality is otherwise specified. SIA provides capabilities for image discovery and access. Data discovery and metadata access (using ObsCoreDM) are defined here. The capabilities for drilling down to data files (and related resources) and services for remote access are defined elsewhere, but SIA also allows for direct access to retrieval.

9.7 SimDAL

The Simulation Data Access Layer (SimDAL) (Languignon and Le Petit et al., 2017) protocol defines a set of resources and associated actions to discover and retrieve simulations and numerical models in the Virtual Observatory. SimDAL and the Simulation Data Model are dedicated to cover the needs for the publication and retrieval of any kind of simulations: N-body or MHD simulations, numerical models of astrophysical objects and processes, theoretical synthetic spectra, etc... SimDAL is divided in three parts. First, SimDAL Repositories store the descriptions of theoretical projects and numerical codes. They can be used by clients to discover theoretical services associated with projects of interest. Second, SimDAL Search services are dedicated to the discovery of precise datasets. Finally, SimDAL Data Access services are dedicated to retrieve the original simulation output data, as plain raw data or formatted datasets cut-outs. To manage any kind of data, eventually large or at high-dimensionality, the SimDAL standard lets publishers choose any underlying implementation technology.

9.8 SLAP

The Simple Line Access Protocol (SLAP) (Osuna, Salgado, Guainazzi, Barbarisi, Dubernet and Tody, 2010) is an IVOA data access protocol which defines a protocol for retrieving spectral lines coming from various Spectral Line Data Collections through a uniform interface within the VO framework. These lines can be either observed or theoretical and will be typically used to identify emission or absorption features in astronomical spectra. It makes use of the Simple Spectral Line Data Model to characterize spectral lines through the use of utypes. The SLAP interface is meant to be reasonably simple to implement by service providers. A basic query will be done in a wavelength range for the different services. The service returns a list of spectral lines formatted as a VOTable. Thus, an implementation of the service may support additional search parameters (some which may be custom to that particular service) to more finely control the selection of spectral lines. The specification also describes how the search on extra parameters has to be done, making use of the support provided by the Simple Spectral Line Data Model

9.9 SSAP

The Simple Spectral Access Protocol (SSAP) (Tody and Dolensky et al., 2012) defines a uniform interface to remotely discover and access one dimensional spectra. SSA is a member of an integrated family of data access altogether comprising the Data Access Layer (DAL) of the IVOA. SSA is based on a more general data model capable of describing most tabular spectrophotometric data, including time series and spectral energy distributions (SEDs) as well as 1-D spectra; however the scope of the SSA interface as specified in this document is limited to simple 1-D spectra, including simple aggregations of 1-D spectra. The form of the SSA interface is simple: clients first query the global resource registry to find services of interest and then issue a data discovery query to selected services to determine what relevant data is available from each service; the candidate datasets available are described uniformly in a VOTable format document which is returned in response to the query. Finally, the client may retrieve selected datasets for analysis. Spectrum datasets returned by an SSA spectrum service may be either precomputed, archival datasets, or they may be virtual data which is computed on the fly to respond to a client request. Spectrum datasets may conform to a standard data model defined by SSA, or may be native spectra with custom project-defined content. Spectra may be returned in any of a number of standard data formats. Spectral data is generally stored externally to the VO in a format specific to each spectral data collection; currently there is no standard way to represent astronomical spectra, and virtually every project does it differently. Hence spectra may be actively mediated to the standard SSA-defined data model at access time by the service, so that client analysis programs do not have to be familiar with the idiosyncratic details of each data collection to be accessed.

9.10 SODA

The Server-side Operations for Data Access (SODA) (Bonnarel and Dowler et al., 2017) API for low-level data access or server side data processing. The initial version describes operations for extracting a subsection of a data file using astronomical coordinates; Future evolution is expected to include performing various kinds of operations: transformations, pixel operations, and applying functions to the data.

9.11 TAP

The Table Access Protocol (TAP) (Dowler and Rixon et al., 2019) defines a service protocol for accessing general table data, including astronomical catalogs as well as general database tables. Access is provided for both database and table metadata as well as for actual table data. This version of the protocol includes support for multiple query languages, including queries specified using the Astronomical Data Query Language within an integrated interface. It also includes support for both synchronous and asynchronous queries. Special support is provided for spatially indexed queries using the spatial extensions in ADQL. A multi-position query capability permits queries against an arbitrarily large list of astronomical targets, providing a simple spatial cross-matching capability. More sophisticated distributed cross-matching capabilities are possible by orchestrating a distributed query across multiple TAP services.

9.12 VTP

The VOEvent Transport Protocol (VTP) (Swinbank and Allan et al., 2017) formalizes a TCP-based protocol for VOEvent transportation that has been in use by members of the VOEvent community for several years and discusses the topology of the event distribution network. It is intended to act as a reference for the production of compliant protocol implementations.

10 Infrastructure Resource Standards

Infrastructure resource standards define or sanction APIs and formats to support for access to shared resources: computing, storage, and science platforms. These standards borrow from or sanction industry standards or provide a common abstraction for users that can be implemented on top of industry standard infrastructure.

10.1 PDL

The Parameter Description Language (PDL) (Zwolf and Harrison et al., 2014) defines a language where parameters are described in a rigorous data model. With no loss of generality, we will represent this data model using XML. It intends to be a expressive language for self-descriptive web services exposing the semantic nature of input and output parameters, as well as all necessary complex constraints. PDL is a step forward towards true web services interoperability.

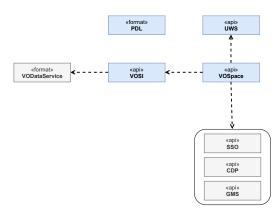


Figure 10: Authentication and Authorization Standards and Dependencies

10.2 UWS

The Universal Worker Service (UWS) (Harrison and Rixon, 2016) pattern defines how to manage asynchronous execution of jobs on a service. Any application of the pattern defines a family of related services with a common service contract. Possible uses of the pattern are also described.

10.3 VOSI

This VO Service Interface (VOSI) (Graham and Rixon et al., 2017) describes the minimum interface that a web service requires to participate in the world-wide network of VO services. Note that this is not required of standard VO services developed prior to this specification, although uptake is strongly encouraged on any subsequent revision. All new standard VO services, however, must feature a VOSI-compliant interface.

10.4 VOSpace

The VOSpace (Graham and Major et al., 2018) API defines an interface to distributed storage. This specification presents the second RESTful version of the interface. It specifies how VO agents and applications can use network attached data stores to persist and exchange data in a standard way.

References

Accomazzi, A., Albrecht, M., Brighton, A., Fernique, P., Guillaume, D., Hanisch, R., Ochsenbein, F., Ortiz, P., Wenger, M. and Wicenec, A. (2001), 'Describing Astronomical Catalogues and Query Results with XML'.

http://vizier.u-strasbg.fr/vizier/doc/astrores.htx

- Boch, T., Fitzpatrick, M., Taylor, M., Allan, A., Paioro, L., Taylor, J. and Tody, D. (2009), 'SAMP — Simple Application Messaging Protocol Version 1.11', IVOA Recommendation 21 April 2009. http://doi.org/10.5479/ADS/bib/2009ivoa.spec.0421B
- Bonnarel, F., Dowler, P., Demleitner, M., Tody, D. and Dempsey, J. (2017), 'IVOA Server-side Operations for Data Access Version 1.0', IVOA Recommendation 17 May 2017, arXiv:1710.08791. http://doi.org/10.5479/ADS/bib/2017ivoa.spec.0517B
- Demleitner, M., Dowler, P., Plante, R., Rixon, G. and Taylor, M. (2012), 'TAPRegExt: a VOResource Schema Extension for Describing TAP Services Version 1.0', IVOA Recommendation 27 August 2012, arXiv:1402.4742.

http://doi.org/10.5479/ADS/bib/2012ivoa.spec.0827D

- Demleitner, M., Harrison, P., Molinaro, M., Greene, G., Dower, T. and Perdikeas, M. (2019), 'IVOA Registry Relational Schema Version 1.1', IVOA Recommendation 11 October 2019. https://ui.adsabs.harvard.edu/abs/2019ivoa.spec.1011D
- Demleitner, M., Plante, R., Linde, T., Williams, R. and Noddle, K. (2016), 'IVOA Identifiers Version 2.0', IVOA Recommendation 23 May 2016, arXiv:1605.07501. http://doi.org/10.5479/ADS/bib/2016ivoa.spec.0523D
- Derriere, S., Gray, N., Demleitner, M., Louys, M. and Ochsenbein, F. (2014), 'Units in the VO Version 1.0', IVOA Recommendation 23 May 2014, arXiv:1509.07267. http://doi.org/10.5479/ADS/bib/2014ivoa.spec.0523D
- Dower, T., Demleitner, M., Benson, K., Plante, R., Auden, E., Graham, M., Greene, G., Hill, M., Linde, T., Morris, D., O'Mullane, W., Rixon, G., Stébé, A. and Andrews, K. (2018), 'Registry Interfaces Version 1.1', IVOA Recommendation 23 July 2018. http://doi.org/10.5479/ADS/bib/2018ivoa.spec.0723D
- Dowler, P., Bonnarel, F., Michel, L. and Demleitner, M. (2015), 'IVOA DataLink Version 1.0', IVOA Recommendation 17 June 2015, arXiv:1509.06152. http://doi.org/10.5479/ADS/bib/2015ivoa.spec.0617D
- Dowler, P., Bonnarel, F. and Tody, D. (2015), 'IVOA Simple Image Access Version 2.0', IVOA Recommendation 23 December 2015. http://doi.org/10.5479/ADS/bib/2015ivoa.spec.1223D

- Dowler, P., Demleitner, M., Taylor, M. and Tody, D. (2017), 'Data Access Layer Interface Version 1.1', IVOA Recommendation 17 May 2017. http://doi.org/10.5479/ADS/bib/2017ivoa.spec.0517D
- Dowler, P., Rixon, G., Tody, D. and Demleitner, M. (2019), 'Table Access Protocol Version 1.1', IVOA Recommendation 27 September 2019. https://ui.adsabs.harvard.edu/abs/2019ivoa.spec.0927D
- Fernique, P., Allen, M., Boch, T., Donaldson, T., Durand, D., Ebisawa, K., Michel, L., Salgado, J. and Stoehr, F. (2017), 'HiPS - Hierarchical Progressive Survey Version 1.0', IVOA Recommendation 19 May 2017, arXiv:1708.09704.

http://doi.org/10.5479/ADS/bib/2017ivoa.spec.0519F

- Fernique, P., Boch, T., Donaldson, T., Durand, D., O'Mullane, W., Reinecke, M. and Taylor, M. (2019), 'MOC - HEALPix Multi-Order Coverage map Version 1.1', IVOA Recommendation 07 October 2019. https://ui.adsabs.harvard.edu/abs/2019ivoa.spec.1007F
- Graham, M., Major, B., Morris, D., Rixon, G., Dowler, P., Schaaff, A. and Tody, D. (2018), 'VOSpace Version 2.1', IVOA Recommendation 21 June 2018.

http://doi.org/10.5479/ADS/bib/2018ivoa.spec.0621G

Graham, M., Rixon, G., Dowler, P., Major, B., Grid and Web Services Working Group (2017), 'IVOA Support Interfaces Version 1.1', IVOA Recommendation 24 May 2017.

http://doi.org/10.5479/ADS/bib/2017ivoa.spec.0524G

- Hanisch, R., IVOA Resource Registry Working Group and NVO Metadata Working Group (2007), 'Resource Metadata for the Virtual Observatory Version 1.12', IVOA Recommendation 02 March 2007, arXiv:1110.0514. http://doi.org/10.5479/ADS/bib/2007ivoa.spec.0302H
- Hanisch, R. J., Farris, A., Greisen, E. W., Pence, W. D., Schlesinger, B. M., Teuben, P. J., Thompson, R. W. and Warnock, III, A. (2001), 'Definition of the Flexible Image Transport System (FITS)'. http://doi.org/10.1051/0004-6361:20010923
- Harrison, P. A. and Rixon, G. (2016), 'Universal Worker Service Pattern Version 1.1', IVOA Recommendation 24 October 2016. http://doi.org/10.5479/ADS/bib/2016ivoa.spec.1024H
- Harrison, P., Burke, D., Plante, R., Rixon, G., Morris, D. and IVOA Registry Working Group (2012), 'StandardsRegExt: a VOResource Schema Extension for Describing IVOA Standards Version 1.0', IVOA Recommendation 08 May 2012, arXiv:1402.4745. http://doi.org/10.5479/ADS/bib/2012ivoa.spec.0508H

Languignon, D., Le Petit, F., Rodrigo, C., Lemson, G., Molinaro, M. and Wozniak, H. (2017), 'Simulation Data Access Layer Version 1.0', IVOA Recommendation 20 March 2017. http://doi.org/10.5479/ADS/bib/2017ivoa.spec.0320L

Lemson, G., Laurino, O., Bourges, L., Cresitello-Dittmar, M., Demleitner, M., Donaldson, T., Dowler, P., Graham, M., Gray, N., Michel, L. and Salgado, J. (2018), 'VO-DML: a consistent modeling language for IVOA data models Version 1.0', IVOA Recommendation 10 September 2018. http://doi.org/10.5479/ADS/bib/2018ivoa.spec.0910L

Lemson, G., Wozniak, H., Bourges, L., Cervino, M., Gheller, C., Gray, N., LePetit, F., Louys, M., Ooghe, B. and Wagner, R. (2012), 'Simulation Data Model Version 1.0', IVOA Recommendation 03 May 2012, arXiv:1402.4744.

http://doi.org/10.5479/ADS/bib/2012ivoa.spec.0503L

- Louys, M., Richards, A., Bonnarel, F., Micol, A., Chilingarian, I., McDowell, J. and IVOA Data Model Working Group (2008), 'Data Model for Astronomical DataSet Characterisation Version 1.13', IVOA Recommendation 25 March 2008, arXiv:1111.2281. http://doi.org/10.5479/ADS/bib/2008ivoa.spec.0325L
- Louys, M., Tody, D., Dowler, P., Durand, D., Michel, L., Bonnarel, F., Micol, A. and IVOA DataModel Working Group (2017), 'Observation Data Model Core Components, its Implementation in the Table Access Protocol Version 1.1', IVOA Recommendation 09 May 2017. http://doi.org/10.5479/ADS/bib/2017ivoa.spec.0509L
- McDowell, J., Tody, D., Budavari, T., Dolensky, M., Kamp, I., McCusker, K., Protopapas, P., Rots, A., Thompson, R., Valdes, F., Skoda, P., IVOA Data Access Layer, Data Model Working Groups and Data Model Working Groups (2007), 'IVOA Spectral Data Model Version 1.03', IVOA Recommendation 29 October 2007.

http://doi.org/10.5479/ADS/bib/2007ivoa.spec.1029M

- Ochsenbein, F., Taylor, M., Donaldson, T., Williams, R., Davenhall, C., Demleitner, M., Durand, D., Fernique, P., Giaretta, D., Hanisch, R., McGlynn, T., Szalay, A. and Wicenec, A. (2019), 'VOTable Format Definition Version 1.4', IVOA Recommendation 21 October 2019. https://ui.adsabs.harvard.edu/abs/2019ivoa.spec.10210
- Osuna, P., Ortiz, I., Lusted, J., Dowler, P., Szalay, A., Shirasaki, Y., Nieto-Santisteban, M. A., Ohishi, M., O'Mullane, W., VOQL-TEG Group and VOQL Working Group. (2008), 'IVOA Astronomical Data Query Language Version 2.00', IVOA Recommendation 30 October 2008,

arXiv:1110.0503. http://doi.org/10.5479/ADS/bib/2008ivoa.spec.10300

- Osuna, P., Salgado, J., Guainazzi, M., Barbarisi, I., Dubernet, M.-L. and Tody, D. (2010), 'Simple Line Access Protocol Version 1.0', IVOA Recommendation 9 December 2010, arXiv:1110.0500. http://doi.org/10.5479/ADS/bib/2010ivoa.specQ12090
- Osuna, P., Salgado, J., Guainazzi, M., Dubernet, M.-L. and Roueff, E. (2010), 'Simple Spectral Lines Data Model Version 1.0', IVOA Recommendation 09 December 2010, arXiv:1110.0505. http://doi.org/10.5479/ADS/bib/2010ivoa.spec.12090
- Plante, R., Demleitner, M., Benson, K., Graham, M., Greene, G., Harrison, P., Lemson, G., Linde, T. and Rixon, G. (2018), 'VOResource: an XML Encoding Schema for Resource Metadata Version 1.1', IVOA Recommendation 25 June 2018. http://doi.org/10.5479/ADS/bib/2018ivoa.spec.0625P
- Plante, R., Demleitner, M., Plante, R., Delago, J., Harrison, P. and Tody, D. (2017), 'Describing Simple Data Access Services Version 1.1', IVOA Recommendation 30 May 2017. http://doi.org/10.5479/ADS/bib/2017ivoa.spec.0530P
- Plante, R., Graham, M., Rixon, G. and Taffoni, G. (2010), 'IVOA Credential Delegation Protocol Version 1.0', IVOA Recommendation 18 February 2010, arXiv:1110.0509. http://doi.org/10.5479/ADS/bib/2010ivoa.spec.0218P
- Plante, R., Stébé, A., Benson, K., Dowler, P., Graham, M., Greene, G., Harrison, P., Lemson, G., Linde, T. and Rixon, G. (2010), 'VODataService: a VOResource Schema Extension for Describing Collections, Services Version 1.1', IVOA Recommendation 02 December 2010, arXiv:1110.0516. http://doi.org/10.5479/ADS/bib/2010ivoa.spec.1202P
- Plante, R., Williams, R., Hanisch, R. and Szalay, A. (2008), 'Simple Cone Search Version 1.03', IVOA Recommendation 22 February 2008, arXiv:1110.0498. http://doi.org/10.5479/ADS/bib/2008ivoa.specQ0222P
- Rots, A. H. (2007), 'Space-Time Coordinate Metadata for the Virtual Observatory Version 1.33', IVOA Recommendation 30 October 2007, arXiv:1110.0504. http://doi.org/10.5479/ADS/bib/2007ivoa.spec.1030R
- Salgado, J., Osuna, P., Rodrigo, C., Allen, M., Louys, M., McDowell, J., Baines, D., Maiz Apellaniz, J., Hatziminaoglou, E., Derriere, S. and Lem-

son, G. (2013), 'IVOA Photometry Data Model Version 1.0', IVOA Recommendation 05 October 2013, arXiv:1402.4752. http://doi.org/10.5479/ADS/bib/2013ivoa.spec.1005S

- Seaman, R., Williams, R., Allan, A., Barthelmy, S., Bloom, J., Graham, M., Hessman, F., Marka, S., Rots, A., Stoughton, C., Vestrand, T., White, R. and Wozniak, P. (2006), 'Sky Event Reporting Metadata (VOEvent) Version 1.11', IVOA Recommendation 1 November 2006. http://doi.org/10.5479/ADS/bib/2006ivoa.spec.1101S
- Servillat, M., Riebe, K., Boisson, C., Bonnarel, F., Galkin, A., Louys, M., Nullmeier, M., Renault-Tinacci, N., Sanguillon, M. and Streicher, O. (2020), 'IVOA Provenance Data Model Version 1.0', IVOA Recommendation 11 April 2020.

https://ui.adsabs.harvard.edu/abs/2020ivoa.spec.0411S

- Swinbank, J. D., Allan, A. and Denny, R. B. (2017), 'VOEvent Transport Protocol Version 2.0', IVOA Recommendation 20 March 2017. http://doi.org/10.5479/ADS/bib/2017ivoa.spec.0320S
- Taffoni, G., Schaaf, A., Rixon, G. and Major, B. (2017), 'SSO Single-Sign-On Profile: Authentication Mechanisms Version 2.0', IVOA Recommendation 24 May 2017, arXiv:1709.00171. http://doi.org/10.5479/ADS/bib/2017ivoa.spec.0524T
- Tody, D., Dolensky, M., McDowell, J., Bonnarel, F., Budavari, T., Busko, I., Micol, A., Osuna, P., Salgado, J., Skoda, P., Thompson, R., Valdes, F. and Data Access Layer Working Group (2012), 'Simple Spectral Access Protocol Version 1.1', IVOA Recommendation 10 February 2012, arXiv:1203.5725.

http://doi.org/10.5479/ADS/bib/2012ivoa.spec.0210T

Wilkinson, M. D., Dumontier, M., Aalbersberg, I. J., Appleton, G., Axton, M., Baak, A., Blomberg, N., Boiten, J.-W., da Silva Santos, L. B., Bourne, P. E., Bouwman, J., Brookes, A. J., Clark, T., Crosas, M., Dillo, I., Dumon, O., Edmunds, S., Evelo, C. T., Finkers, R., Gonzalez-Beltran, A., Gray, A. J., Groth, P., Goble, C., Grethe, J. S., Heringa, J., 't Hoen, P. A., Hooft, R., Kuhn, T., Kok, R., Kok, J., Lusher, S. J., Martone, M. E., Mons, A., Packer, A. L., Persson, B., Rocca-Serra, P., Roos, M., van Schaik, R., Sansone, S.-A., Schultes, E., Sengstag, T., Slater, T., Strawn, G., Swertz, M. A., Thompson, M., van der Lei, J., van Mulligen, E., Velterop, J., Waagmeester, A., Wittenburg, P., Wolstencroft, K., Zhao, J. and Mons, B. (2016), 'The fair guiding principles for scientific data management and stewardship', *Scientific Data* 3(1), 160018. https://doi.org/10.1038/sdata.2016.18

Zwolf, C. M., Harrison, P., Garrido, J., Ruiz, J. E. and Le Petit, F. (2014), 'Parameter Description Language Version 1.0', IVOA Recommendation 23 $\,$ May 2014, arXiv:1509.08303.

http://doi.org/10.5479/ADS/bib/2014ivoa.spec.0523Z